Muhammad Sheraz AHSAN, Pakistan, Salman ATIF, Pakistan, Christiaan LEMMEN, the Netherlands, Ejaz HUSSAIN, Pakistan, Mila KOEVA, the Netherlands, Jaap ZEVENBERGEN, the Netherlands, Zahir ALI, Pakistan, Abdul WAHEED, Pakistan

Key words: Sustainable Development Goals, Sustainable Cities, Board of Revenue, Punjab Land Record Authority, Capital Development Authority, Real Estate, Cadastre

SUMMARY

The Urban Land Administration System (LAS) includes land tenure, value, use, and development and has significant social, fiscal, legal, and technical implications. An outdated LAS can create challenges and obstacles to achieving sustainable societal development. In 2015, the United Nations established the Sustainable Development Goals (SDGs) to ensure peace and prosperity for all by protecting the planet and ending poverty. This research aims to assess the capacity of urban LASs to achieve the SDGs related to land and property. The research methodology includes identifying the SDG targets and goals related to urban LAS, conducting an appraisal of existing urban LAS organizations in the study area and their challenges, and assessing SDGs in the context of urban LAS policies and legislative frameworks using a literature review and owner-buyer interviews based on a questionnaire. Pakistan's population rapidly grew from 132.35 million in 1998 to 241.5 million in 2023. The annual growth rate in urban areas is notably higher at 3.65 percent compared to rural areas' 1.9 percent, putting a considerable burden on existing manual LASs. There is a hybrid legislative framework for urban areas, including the British colonial system and the contemporary system. The results show that Pakistan falls behind in achieving most of the SDGs targets related to LAS. We interviewed 119 owner-buyers belonging to different LASs, and most of them faced difficulties while interacting with the LASs. Most believe computerization, GIS technology, and national/international standards can resolve issues and improve LAS efficiency. Pakistan has started LASs computerization, and achieving SDGs in the near future may be possible.

Assessing Urban Land Administration Capacity to Achieve 2030 Agenda for Sustainable Development in Pakistan (12905)

شہری زمین وحیائیداد کا انظام وانصرام اسس میں موجود حیائیدادوں کی ملکیت کی معسلومات،مالسیات کی وصولی، زمسین کامختلف اعت راض ومت اصید کے لیے استعال اور اسس مسیں موجو د بنیادی شہسری ڈھسانیج کی ترقی پر مشتمل ہو تاہے اور ان سب کاسمیاج، معیشت، قوانین اور صنعت وحسر فیہ پر -رے اثرات ہیں۔اگر شہ—ری زمسین و وحبائب داد کا انتظبام وانص—رام موثر ط—ریقے سے فعبال _نے ہو اور ئے۔ سندر سودہ ہو چکا ہو تو ہے۔ پائٹ یدار سمباجی ترقی مسین ایک بہت بڑی رکاوٹ اور آزمانٹس ہے۔ سنہ ۲۰۱۵ مسین اقوام متحیدہ نے پائے دار ترقی کے اہدانے مقسر ر کے تاکہ کو عنسربت کے حناتمے اور اسس سیارے کو محفوظ بنانے سے تمیام دنیا والوں کو امن وخوشحیالی نصیب ہو۔اسس شحقیق کامقصید سے سے کہ ہم شہرری زمسین وحسائب داد کا انتظام وانصب رام کرنے والے نظام کی استعداد کار کو حسائج سکیں کہ آباوہ زمسین وحسائب داد سے ستعساق مائے بدار ترقی کے احبیدانے کے حصول کی کتنی صبالاحیت رکھتے ہیں۔اسس تحقیقی مت الہ مسیں ہم نے سب سے پہلے زمسین ووحسائب داد سے متعبلقہ ہائب دار ترقی کے معتباصب دواہدانیہ کی نشاندہی کی ہے اور زمسین و وحسائب داد کا انتظبام کرنے والی تنظیموں کی استعداد کار اور ان کو در پیشس مسیائل کا حسائزہ لسا ہے۔اسس تحقیقی معت الدمسين ہم نے زمسين وحسائب داد کے مالکان اور حنسر پداروں کی رائے کو بھی شامسل کسا ہے۔ سنہ ۱۹۹۸ مسیں پاکستان کی کل آبادی تقسریب تسییرہ کروڑ تئیں لاکھ تھی جو ۲۰۲۳ میں تسییزی سے بڑھ کرچوبیس کروڑیٹ مدرہ لاکھ تکے پہنچے گئی۔ دیہاتی عبلاقوں کی آبادی مسیں بڑھوتری ایک اے اے ارشار ہے۔ نوفیصید جبکہ شہسری عبلاقوں مس ہے بڑھوتری کافی زیادہ ہے جسکی سشرح تین اہشارے چھ فیصہ ہے جسکی وحب سے شہرری عبلاقوں کے انظامی معاملات حناص طور پرزمسین وحسائب داد کے دستی انظهام پر احیسا حناصب دیاو ہے۔نتائج سے معسلوم ہو تاہے کہ پاکستان اقوام متحدہ کے وضع کر دہ اہدانے کے حصول حناص طور پر زمسین وحبائییداد سے متعباقہ اہدان کے حصول مسیں کافی پیھیے ہے۔ زمسین وحسائیہ اد کے ۱۱۹مالکان اور حنسریداروں مسیں زیادہ ترکی رائے کے مطبابق ان کوزمسین وحسائب داد سے متعسلق کاموں مسیں کافی مسیائل کا سامن در پیشس رہاہے، تاہم انگی رائے کامطیابق موجودہ نظیام مسیں کمپیوٹرائزیشن، جغسرافسائی معسلومات کے نظیام کااستعال، قومی اوربین الاقوامی معسارات کولاگو کرنے سے ان مسائل سے کافی حسد تک چیٹکارہ مسکن ہے ۔ پاکستان مسیں زمسین وحسائے داد کے انتظام کے لے کمپیوٹر ائزیشن کا آغناز ہو چکاہے ،اور مستقبل متریب مسیں امکان ہے کہ پائٹیدار ترقی کے ان اہداف تک پہنچناممسکن ہوسکے۔

Assessing Urban Land Administration Capacity to Achieve 2030 Agenda for Sustainable Development in Pakistan (12905)

Muhammad Sheraz AHSAN, Pakistan, Salman ATIF, Pakistan, Christiaan LEMMEN, the Netherlands, Ejaz HUSSAIN, Pakistan. Mila KOEVA, the Netherlands. Jaap ZEVENBERGEN, the Netherlands, Zahir ALI, Pakistan, Abdul WAHEED, Pakistan

1. INTRODUCTION

Land Administration Systems (LASs) in Pakistan are technically categorized into the Board of Revenue (BoR) and the Contemporary systems in urban areas. The BoR was introduced and established during the British Colonial era a hundred years ago (Ali & Nasir, 2010; Baden-Powell, 1892; Nayak, 2020; Robinson, 1856; Sengupta et al., 2016). As cities expanded, urban LAS started taking shape in the country. Multiple LAS stakeholders have evolved under the Contemporary system in urban areas. Organizations such as Development Authorities (DA), Housing Authorities (HA), Private Housing Societies (PHS), Cooperative Housing Societies (CHS), Municipal Corporations (MC), Excise and Taxation Departments (ET&D), Cantonment Boards (CB), Federal Board of Revenue (FBR), and provincial Boards of Revenues are involved in the Contemporary system (Ahsan et al., 2023). As a national surveying and mapping agency, the Survey of Pakistan is neither mandated to perform LAS functions nor demarcate land boundaries. Instead, the LAS organizations have internal arrangements to conduct physical field surveys to demarcate boundaries without any datum, projection, or coordinate system. Pakistan's LASs are manual, fragmented, and disintegrated. Pakistan's population has experienced rapid growth, increasing from 132.35 million in 1998 to 241.5 million in 2023. Notably, the annual growth rate in urban areas is 3.65 percent, significantly higher than the 1.9 percent growth rate in rural areas. This substantial population growth has placed a significant burden on existing manual LASs. Figure 1 provides a concise overview of the significant historical milestones in Pakistan's LAS.

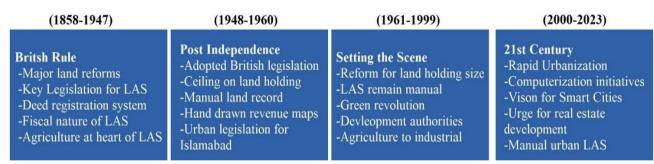


Figure 1: The historical evolution of LAS in Pakistan

A LAS consists of four core functions: Land Tenure, Land Value, Land Use, and Land Development (Enemark et al., 2005). Table 1 provides an overview of the LAS organizations and their function in Islamabad and Rawalpindi. Land tenure is the documented relationship between people and land, established by society and governed by rules to secure property and

Assessing Urban Land Administration Capacity to Achieve 2030 Agenda for Sustainable Development in Pakistan (12905)

Muhammad Sheraz Ahsan, Salman Atif (Pakistan), Christiaan Lemmen (Netherlands), Ejaz Hussain (Pakistan) and Mila Koeva (Netherlands)

FIG Regional Conference 2024 - Nepal Climate Responsive Land Governance and Disaster Resilience: Safeguarding Land Rights Kathmandu, Nepal, 14–16 November 2024 land rights (FAO, 2002; Payne, 2001). The relationship (formal or informal and legal or customary) is a fundamental cornerstone for developing and implementing responsible and efficient LASs. In principle, land tenure clearly and conclusively describes the Rights, Restrictions, and Responsibilities (RRR) related to immovable properties. Land valuation is concerned with taxation, whereas land use and development are associated with the rational allocation of land for city sustainable growth as per master plan and effective enforcement of building bylaws. A well-functioning LAS can be built on an integrated geospatial information infrastructure to achieve sustainable social, environmental, and economic development, as shown in Figure 2.

Table 1: Types and functions of organizations for LA process in Islamabad and Rawalpindi

Who	Function				
LAS Organization	LAS Organization Name	Land	Land	Land	Land
Type		Tenure	Use	Value	Development
Public	Development Authority (DA)	✓	✓	✓	✓
(Government)	Provincial Board of Revenue	✓	×	✓	×
	(BoR)				
	Federal Board of Revenue (FBR)	×	×	✓	×
	Excise and Taxation Department	*	×	✓	×
	(ET&D)				
	Cantonment Board (CB)	×	✓	×	✓
Semi-Government	Housing Authority (HA)	✓	✓	×	✓
Private	Cooperative House Scheme	✓	✓	×	✓
	(CHS)				
	Private Housing Scheme (PHS)	✓	✓	×	✓



Assessing Urban Land Administration Capacity to Achieve 2030 Agenda for Sustainable Development in Pakistan (12905)

Figure 2: The components of LAS to achieve sustainable development (Enemark, 2006)

The purpose of the research is to assess the capacity of LAS organizations in Pakistan to contribute to the achievement of the United Nations Sustainable Development Goals (SDGs). This evaluation will involve conducting a review of the LAS organization's capacity and interviews with property owner-buyers. Section 2 will examine the background of LAS and provide an overview of the study area, while Section 3 will explore the capacity, administration, and hierarchy of LAS organizations. Section 4 will contain research results with information about LAS-related SDGs and the findings from interviews with property owner-buyers to determine the capacity of LAS. Lastly, the research's conclusions will be presented in Section 5.

2. STUDY AREA

The study area consists of Islamabad and Rawalpindi cities in Pakistan, with a total area of 906.5 square km and 415 square km, respectively. Islamabad (including suburbs or rural areas) is Pakistan's federal capital territory and the 6th most populous city (2.364 million). Rawalpindi (comprising municipal and cantonment limits) is a garrison city located in Punjab province, and it is the 4th most populated (3.358 million) in Pakistan. The twin cities are home to the third-largest urban population in Pakistan (PBS, 2024b). According to 2023 Sentinel-2 satellite land cover data (Karra et al., 2021), the total built-up area of Islamabad was 683 square km (51 percent), while Rawalpindi's was 226.5 square km (55 percent).

A private housing society acquires land from private land owners and prepares a land use plan by allocating land for residential, commercial, parks, roads, schools, graveyards, areas, etc. The land use plan is submitted to the relevant development authority for approval and proof showing that all the land has been acquired by the housing society. A no-objection certificate is issued by the development authority to the housing if the land use plan complies with their bylaws. A housing society is illegal if it fails to obtain the required no-objection certificate from the development authority and starts selling its properties. The total number of housing societies in the jurisdiction of five major DAs of Punjab are around 3,386, and more than half of those are illegal, see Fejl! Henvisningskilde ikke fundet. The approved societies only account for 29 percent of the total, while the under-process societies comprise 16 percent. Due to a lack of development control, violations of land use, and master plan regulations, around 70 percent of PHSs and CHSs are declared illegal in Islamabad and 77 percent illegal in Rawalpindi by development authorities (CDA, 2023; Govt. of Punjab, 2024). Due to the loopholes in the LASs, prolonged litigations and land grabbing are common; see Fejl! Henvisningskilde ikke fundet. and Fejl! Henvisningskilde ikke fundet.

Assessing Urban Land Administration Capacity to Achieve 2030 Agenda for Sustainable Development in Pakistan (12905)

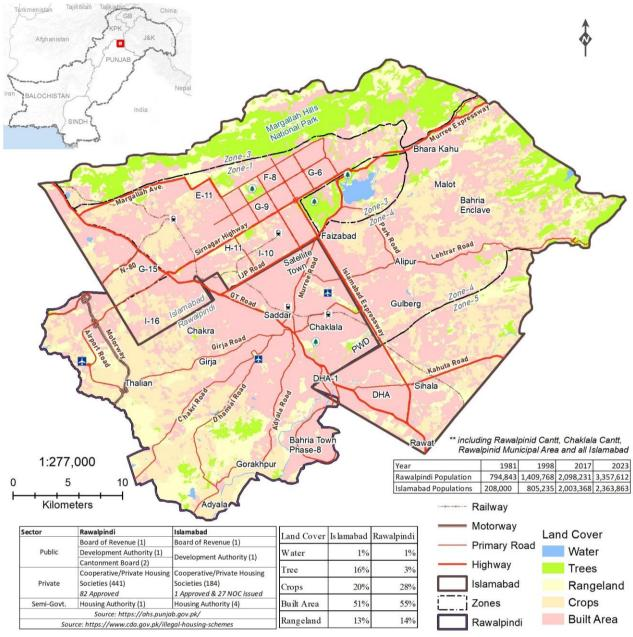


Figure 3: The study area map of Islamabad and Rawalpindi shows ESRI-based Sentinel Land Cover data for 2023. The data is available freely on ESRI Living Atlas as a Web Mapping Service.

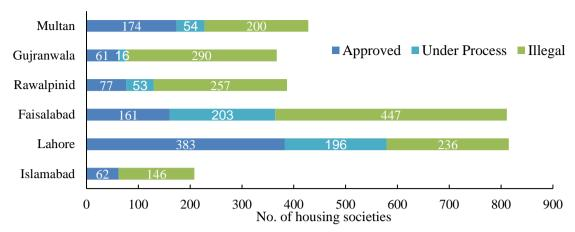


Figure 4: The status of housing societies in major cities of Punjab and Islamabad (CDA, 2023; Govt. of Punjab, 2024)

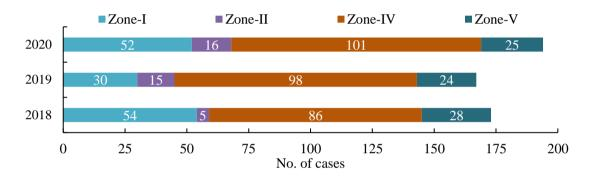


Figure 5: Zone-wise land grabbing cases in Islamabad during 2018-20 (Source: Islamabad Police)

Table 02: Status of land dispute cases at revenue courts in Islamabad during 2021

Davanua Caunt Tuna	Property Litigation Status (2021)		
Revenue Court Type	Decided	Pending	
Chief Commissioner	08	20	
Commissioner	30	62	
Collector	96	65	
Total	134	147	

3. URBAN LAS ORGANIZATIONS

3.1 Public LAS Organizations

3.1.1 Capital Development Authority

The CDA was established in 1960 with a mandate to perform planning, development, regulation, and management of municipal services, tax collection, health, education, recreation, environment, and real estate in Islamabad. Most of the CDA operations related to the land tenure are administered by the Estate Wing and executed through a One Window Operation. The

Assessing Urban Land Administration Capacity to Achieve 2030 Agenda for Sustainable Development in Pakistan (12905)

Muhammad Sheraz Ahsan, Salman Atif (Pakistan), Christiaan Lemmen (Netherlands), Ejaz Hussain (Pakistan) and Mila Koeva (Netherlands)

FIG Regional Conference 2024 - Nepal

Climate Responsive Land Governance and Disaster Resilience: Safeguarding Land Rights Kathmandu, Nepal, 14–16 November 2024

Islamabad Capital Territory Local Government Act (2015) and (2021) authorized the Metropolitan Corporation of Islamabad (MCI) to take charge of different activities related to services, development, utilities, environment, revenues, and tax collection in Islamabad. There is a long-standing controversy and overlap of jurisdictions between the MCI and the CDA, which are being resolved through court cases (DAWN, 2021; Kiyani, 2020). The MCI has still not functioned due to the suspension of local government for many years. The organizational and administrative hierarchy of CDA and MCI is given in Figure 6, Figure 7, and Figure 8, Figure 9, respectively. The red-highlighted administrative departments in Figure 7 are the ones to be transferred from CDA to MCI.

Along with its responsibilities as an urban regulatory body, the CDA is also mandated to develop housing schemes in Islamabad. The CDA manages the record of 184,971 housing units with a total area of 222 square km. in Zone-I of Islamabad (CDA, 2005; PBS, 2024a). The CDA was operating below capacity, as 35 percent of its top management positions were vacant in seven wings (CDA, 2020a).

The CDA Estate Wing is concerned with land tenure and to perform various LAS functions as given in Table 3. The One Window Operation was shifted to the Technology Wing in 2023.

Table 3: CDA estate Wing Functions and Human Resources (CDA, 2020a)

Sr	Directorate	Function	Employees
1	Estate Management-I	Residential plot management	103
2	Estate Management-II	Non-residential plots management	75
3	Enforcement	Remove illegal construction	472
4	Land and Rehabilitation	Land acquisition to develop new	203
		housing schemes	
5	Law	Court cases and legal advice	10
6	One Window Operation	Services delivery for allotment,	35
		transfer of property	
	Total No. of Employees		

Assessing Urban Land Administration Capacity to Achieve 2030 Agenda for Sustainable Development in Pakistan (12905)

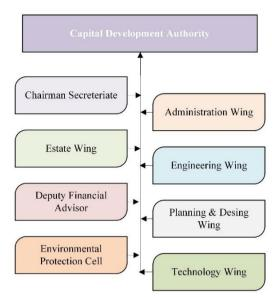
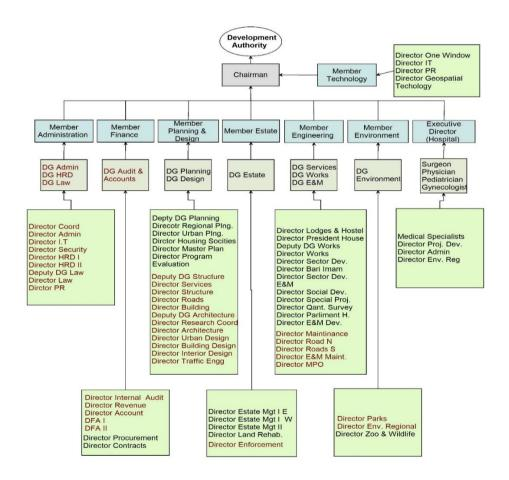


Figure 6: CDA organization hierarchy showing various directorates that perform urban administration and management functions



Muhammad Sheraz Ahsan, Salman Atif (Pakistan), Christiaan Lemmen (Netherlands), Ejaz Hussain (Pakistan) and Mila Koeva (Netherlands)

FIG Regional Conference 2024 - Nepal Climate Responsive Land Governance and Disaster Resilience: Safegu

Climate Responsive Land Governance and Disaster Resilience: Safeguarding Land Rights Kathmandu, Nepal, 14–16 November 2024

Figure 7: CDA administration hierarchy showing executive posts and key human resources who perform administration and management function (CDA, 2020a)



Figure 8: MCI organization hierarchy showing various directorates that perform urban administration and management functions in Islamabad (CDA, 2020a)

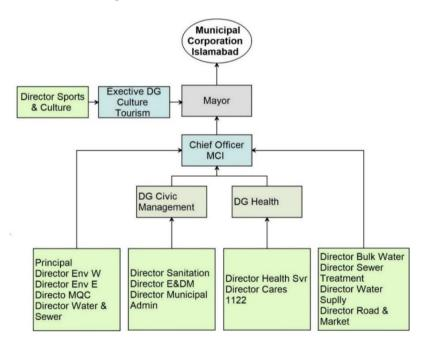


Figure 9: MCI administration hierarchy showing executive posts and key human resources who perform administration and management functions in Islamabad (CDA, 2020a)

About 70 percent of the human resources at the Estate Wing of CDA have tertiary-level educational qualifications (equivalent to O-Levels/10 years or less, mostly non-technical); detail is given in Figure 10. More than 50% of the Wing employees belong to the enforcement directorate who have duties to remove illegal constructions in Islamabad.

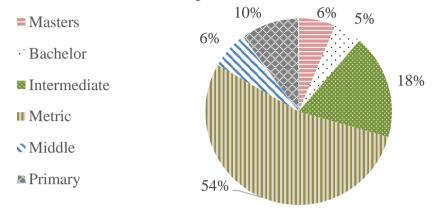


Figure 10: Educational qualification of CDA estate wing human resources who perform urban LA functions (CDA, 2020a)

Until 2023, CDA had no sanctioned human resources with technical capacity for Geographic Information Science (GIS) and Remote Sensing (RS). In 2023, the CDA IT Directorate was revamped and upgraded into a Technology Wing, including Geospatial Technology, involving skilled GIS and RS human resources to enhance CDA functions. The Geospatial Technology initiative aimed to digitalize manual paper maps, drawings, and layout plans using satellite and drone images and develop a decision support system. However, the fate of the initiative is still hanging in the air as it was planned for two years (Abbasi, 2024)

3.1.2 <u>Rawalpindi Development Authority</u>

The RDA in Rawalpindi performs a minimal role in land tenure management. The RDA estate management department manages the ownership record of only a few housing schemes, whereas most of the city's land tenure is managed by BoR. The core functions of RDA are urban planning, regulating private housing schemes, rational land use allocation, building bylaws, sanitation, and water supply, among others; see Figure 11.

3.1.1 Board of Revenue and Cantonment Board

The BoR in Islamabad and Punjab province urban areas, including Rawalpindi, has different roles and responsibilities. The BoR plays a crucial role in land tenure management in Rawalpindi through sale deed registration and its mutation in the Record of Rights register. The BoR in Islamabad has a limited role, where an allotment letter is issued to an owner as legal proof of property ownership and is the source for land tenure management. The BoR capacity in Islamabad is given in the Figure 12 (Ali, 2013; Ali & Nasir, 2010). BoR has an operational

Assessing Urban Land Administration Capacity to Achieve 2030 Agenda for Sustainable Development in Pakistan (12905)

Muhammad Sheraz Ahsan, Salman Atif (Pakistan), Christiaan Lemmen (Netherlands), Ejaz Hussain (Pakistan) and Mila Koeva (Netherlands)

FIG Regional Conference 2024 - Nepal Climate Responsive Land Governance and Disaster Resilience: Safeguarding Land Rights Kathmandu, Nepal, 14–16 November 2024 setup to manage LAS in Islamabad with a similar hierarchy as given in Figure 12 and discussed in detail by (Ahsan, Hussain, Lemmen, Zevenbergen, et al., 2024).

The BoR is upgrading the outdated LAS introduced during the British Colonial era. The Punjab Land Record Authority (PLRA) was established in 2017 to computerize and manage rural land tenure under the BoR. The PLRA, with the support of the World Bank, established the Land Record Management Information System (LRMIS) to facilitate rights holders with online land record availability, mostly in rural areas. In 2022, the Punjab Urban Land Systems Enhancement (PULSE) project (with the World Bank technical and financial support) was initiated to provide digital cadastral maps (both rural and urban areas) for LRMIS, digitalization of urban land records, development of spatial data infrastructure, computerization of deed registration records, and implementing unified LAS (see Figure 13). A future merger of the PULSE as a Geospatial Technology Wing in the existing PLRA (see Figure 14), and further enhancement of LRMIS with digital cadastral maps is under development. Cantonment Boards in Rawalpindi manage their land valuation, land use, and land development functions. However, land tenure in CBs is managed by BoR. Give more detailed descriptions of the figures below.

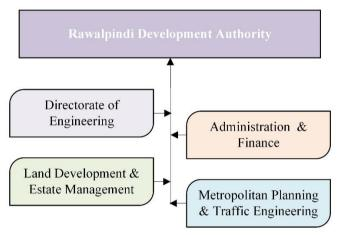


Figure 11: RDA organizational hierarchy showing various directorates that perform urban administration and management functions in Rawalpindi

Assessing Urban Land Administration Capacity to Achieve 2030 Agenda for Sustainable Development in Pakistan (12905)

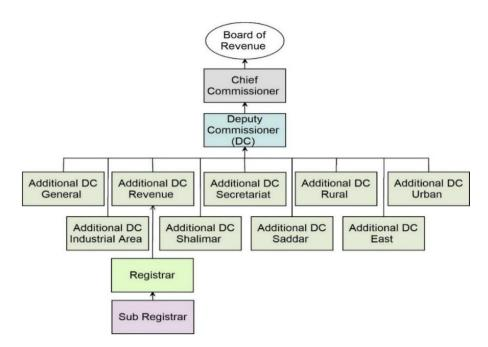


Figure 12: The BoR administrative hierarchy showing executive posts and key human resources who perform administration and management functions in Islamabad

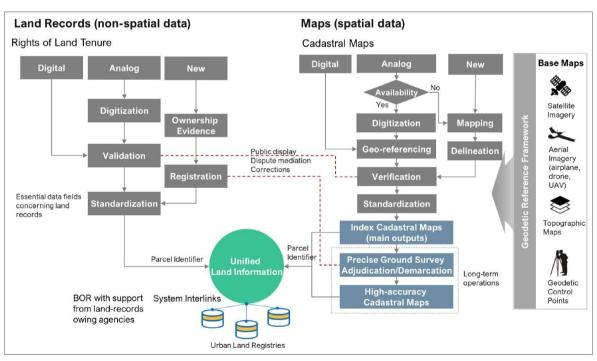


Figure 13: World Bank has proposed a unified land information by creating digital land records and cadastral maps using satellite/drone imagery and geodetic network under the PULSE Project (World Bank, 2022)

Muhammad Sheraz Ahsan, Salman Atif (Pakistan), Christiaan Lemmen (Netherlands), Ejaz Hussain (Pakistan) and Mila Koeva (Netherlands)

FIG Regional Conference 2024 - Nepal

Climate Responsive Land Governance and Disaster Resilience: Safeguarding Land Rights Kathmandu, Nepal, 14–16 November 2024

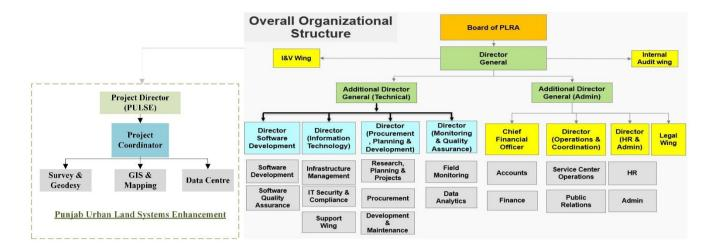


Figure 14: PLRA organizational hierarchy (PLRA, 2024) and PULSE as its future geospatial extension

3.2 Private and Semi-Government LAS Organizations

Under the bylaws of development authorities, the PHSs and CHSs develop housing schemes in urban areas. Private LAS organizations are not authorized to maintain land tenure registration through allotment files. A deed registration at a (sub) registrar's office is mandatory and is the only valid proof of property ownership in urban areas.

As the source of land tenure registration, the allotment file is authorized to semi-government organizations through legislation, such as the Defence Housing Authority (DHA) Act 2013 and the Federal Government Employees Housing Authority (FEGHA) Act 2020. However, both private and semi-government LAS organizations prepare their housing societies' layout plans according to the land use guidelines provided by the development authority through bylaws. Land valuation is done through BoR, ET&D, and FBR. Most private and semi-government LAS organizations have administrative and organizational hierarchies similar to CDA/RDA.

4. SDGs and URBAN LASS CAPACITY ASSESSMENT

In order to evaluate the capabilities of LASs in Islamabad and Rawalpindi, interviews were conducted with land and property owner-buyers associated with public, private, and semi-government LAS organizations. The authors visited these organizations in person and collected input using printed questionnaires. A total of 119 owners/buyers provided their responses. The data was entered into Microsoft Excel for analysis, with summaries and graphs prepared, as shown in Table 4 and following sub-sections.

Table 4: LASs capacity assessment questionnaire survey details

	Owner-Buyer			
City	Private	Public	Semi-Govt.	

Assessing Urban Land Administration Capacity to Achieve 2030 Agenda for Sustainable Development in Pakistan (12905)

Muhammad Sheraz Ahsan, Salman Atif (Pakistan), Christiaan Lemmen (Netherlands), Ejaz Hussain (Pakistan) and Mila Koeva (Netherlands)

FIG Regional Conference 2024 - Nepal

Climate Responsive Land Governance and Disaster Resilience: Safeguarding Land Rights Kathmandu, Nepal, 14–16 November 2024

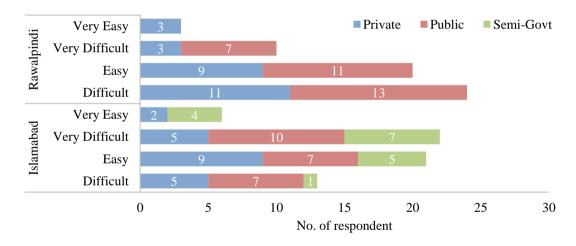
	LAS Organization	LAS Organization	LAS Organization
Islamabad	21	24	17
Rawalpindi	26	31	0
Total	47	55	17

In 2015, the United Nations rolled out overarching development goals (SDGs) to ensure peace and prosperity for everyone, protect the planet, and end poverty. The SDGs envision global sustainability until 2030. The SDGs have 17 targets and 169 goals to tackle the challenges faced by humanity. Unger et al. (2021) and Ahsan, Hussain, Lemmen, Chipofya, et al. (2024) have identified the SDGs targets that are related to LAS. The following sub-sections discuss LASs capacity in Pakistan to achieve the SDGs targets.

4.1. SDG Target 1.4

SDG Target 1.4 says, "By 2030, ensure that all men and women, in particular the poor and the vulnerable, have equal rights to economic resources, as well as access to basic services, ownership and control over land and other forms of property, inheritance, natural resources, appropriate new technology and financial services, including microfinance".

More owner-buyers found it difficult to interact with the existing LASs to transfer and verify their ownership information (see Figure 15 and Figure 16), more respondents were unsatisfied with the process (Figure 17) and they faced long queues and delays in registration and transfer of property (Figure 18). Government of Pakistan (2022) has provided an overview of the status of SDGs in the country. The report does not include an update of relevant details on Target 1.4. The capacity of LAS organizations in Pakistan is still evolving to achieve Target 1.4.



Assessing Urban Land Administration Capacity to Achieve 2030 Agenda for Sustainable Development in Pakistan (12905)

Figure 15: Is it easy for a prospective buyer to verify the seller's record of urban property? (attribute and map)

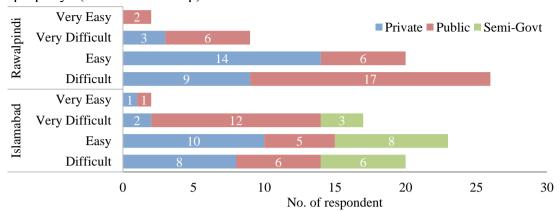


Figure 16: Is it easy and convenient to transfer the allotment (registry) of urban property?



Figure 17: Are you satisfied with the allotment process (registry) and its transfer in urban areas?



Figure 18: Have you faced long queues and delays for allotment and transfer (registry) of urban property?

4.2. SDG Target 2.3

Target 2.3 describes, "By 2030, double the agricultural productivity and incomes of small-scale food producers, in particular women, indigenous peoples, family farmers, pastoralists and fishers, including through secure and equal access to land, other productive resources and

Assessing Urban Land Administration Capacity to Achieve 2030 Agenda for Sustainable Development in Pakistan (12905)

inputs, knowledge, financial services, markets and opportunities for value addition and non-farm employment."

In order to accomplish the target of ensuring secure and equitable land access for all, online and traceable digital transactions and convenient availability of land records are necessary. Most owner-buyers preferred the availability of land records in digital form, see Figure 19. More owner-buyers are not satisfied with the existing land record-keeping system. There are ongoing initiatives like LRMIS, PLUSE, and the creation of geospatial technology wings to upgrade and digitalize the records in the future. The LAS ogranization capcity is being upgraded to achieve the Target 3.2 by 2030.

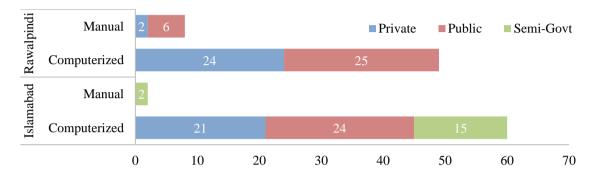


Figure 19: What is the preferred mechanism for urban property record keeping?



Figure 20: Are you satisfied that the current urban property record-keeping mechanism is safe and error-free?

4.3. SDG Target 5.a

SDG Target 5.a emphasis "Undertake reforms to give women equal rights to economic resources, as well as access to ownership and control over land and other forms of property, financial services, inheritance and natural resources, in accordance with national laws." Women do not enjoy social rights and are marginalized in Pakistani society (Butt & Asad, 2016; Hussain & Jullandhry, 2020). They suffer from many social issues, including mandatory property ownership rights deprivation (Khaleel et al., 2023). Only 2.3% of women hold a managerial position (Govt of Pakistan, 2022). Legally, women are entitled to enjoy land rights.

Assessing Urban Land Administration Capacity to Achieve 2030 Agenda for Sustainable Development in Pakistan (12905)

The rights are vested through inheritance from their parents. For example, the share of two women is equal to a man for property inheritance transfer from their parents. Various laws exist in the country to achieve equal rights for women to access ownership and control over land and property; however, their implementation is poor. The awareness of land property rights and legal protection for women is also limited. The survey respondents said that there is an unavailability and lack of awareness of LAS-related laws and policies (see Figure 23 and Figure 22)

- Land Revenue Act (1967) Amendment 2012
- Muslim Personal Law (1962)
- The Partition of Immovable Property Act (2012)
- The Enforcement of Women's Property Rights Act (2020)

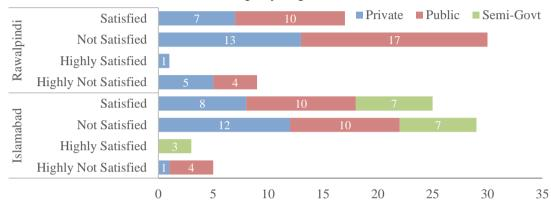


Figure 21: Are you satisfied with the laws and policies governing urban LAS?

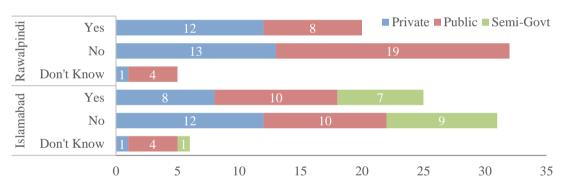


Figure 22: Is the information related to the laws and policies of your relevant organization available easily or online?

Assessing Urban Land Administration Capacity to Achieve 2030 Agenda for Sustainable Development in Pakistan (12905)



Figure 23: Are you aware of laws, rights, restrictions, and responsibilities related to your urban property?

4.4. SDG Target 8.2

Target 8.2 advocates "Achieve higher levels of economic productivity through diversification, technological upgrading and innovation, including through a focus on high-value added and labour-intensive sectors."

Achieving decent work and economic growth through innovation and technological development is an important milestone. Pakistan is struggling with tax and revenue collection and falls behind in achieving the targets and unlocking the potential for economic growth (Ali & Imran, 2021; Hasan, 2022; Khan, 2021; Wani et al., 2020). Innovation and technology adoption can further alleviate the problem and support economic growth. Most of the owner-buyers agreed to adopt the computerization, GIS technology, and standards to improve the productivity of existing LASs (see Figure 24 and Figure 25)



Figure 24: Do you agree that GIS and Computerization can solve the problems related to urban LAS?

Assessing Urban Land Administration Capacity to Achieve 2030 Agenda for Sustainable Development in Pakistan (12905)

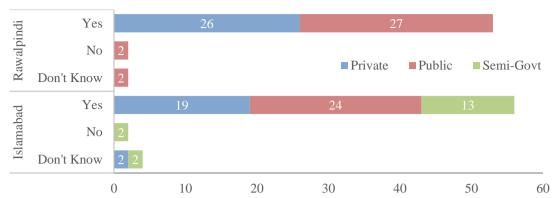


Figure 25: Do you agree that a national or international standard is required for synchronized and effective urban LAS?

4.5. SDG Target 11.1 and 11.3

Target 11.1 states, "By 2030, ensure access for all to adequate, safe, and affordable housing and basic services and upgrade slums."

Target 11.2 describes, "By 2030, provide access to safe, affordable, accessible and sustainable transport systems for all, improving road safety, notably by expanding public transport, with special attention to the needs of those in vulnerable situations, women, children, persons with disabilities and older persons."

Sustainable urban development in Asia is crucial as most of the future global urban development is anticipated in the region. To tackle the challenges and provide access to safe and affordable housing for all becomes an important goal. The currently manual nature of LAS has loopholes and issues in locating suitable land for affordable housing (Malik et al., 2020; Tariq et al., 2018; World Bank, 2022). In Pakistan, 56% of the urban population currently lives in slums (World Bank, 2020). There is a shortage of around 10 million housing units in the country. For example, the demand for 25,000 housing units in the capital city of Islamabad is being met with 3,000 units annually (ADB, 2024; CDA, 2020b; World Bank, 2022). Pakistan also lacks a participatory approach to urban planning and development (Hasan et al., 2021; Javed et al., 2020).

Assessing Urban Land Administration Capacity to Achieve 2030 Agenda for Sustainable Development in Pakistan (12905)

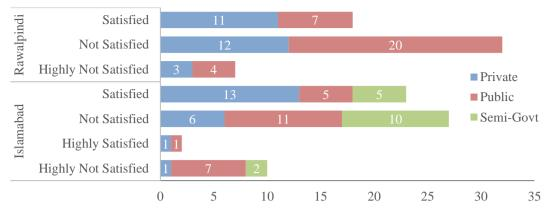


Figure 26: Are you satisfied with the existing urban LASs?

4.6. SDG Target 16.5 and 16.6

Target 16.5 underlines, "Substantially reduce corruption and bribery in all their forms." Target 16.6 advocates, "Develop effective, accountable and transparent institutions at all levels." The conventional LASs have been notorious due to corruption, where officials mainly exploit the manual nature of LAS (AGPR, 2017; Rahman, 2024). The survey responses also indicate the prevalence of corruption in LASs, especially under the government-controlled LASs, see Figure 27.

Developing effective, accountable, and transparent institutes, including LAS organizations in the country, is critical (Shabbir et al., 2020). The LAS stakeholders are facing issues, especially those dealing with organizations under government control (Ahsan et al., 2023; Ali et al., 2013). Many respondents strongly agreed that the ongoing computerization of LASs, especially the use of GIS, is important to ensure transparency and accountability in LAS operations.



Figure 27: Is the process of urban property allotment and (registry) transparent and corruption-free?

4.7. SDG Target 17.1

Target 17.1 promotes "Strengthen domestic resource mobilization, including through international support to developing countries, to improve domestic capacity for tax and other revenue collection." The potential for tax and revenue related to land and property in the country is high; however, the collection is too low (Hasan, 2022; Khan, 2021; Wani et al., 2020). Upgrading the current manual LASs, improving their capacity, and mobilizing local resources in an integrated and efficient manner is critical

Assessing Urban Land Administration Capacity to Achieve 2030 Agenda for Sustainable Development in Pakistan (12905)

Muhammad Sheraz Ahsan, Salman Atif (Pakistan), Christiaan Lemmen (Netherlands), Ejaz Hussain (Pakistan) and Mila Koeva (Netherlands)

FIG Regional Conference 2024 - Nepal Climate Responsive Land Governance and Disaster Resilience: Safeguarding Land Rights Kathmandu, Nepal, 14–16 November 2024 to strengthening domestic tax and revenue. The owner-buyers also said that the valuation of the property does not correspond to the property's actual market value, see Figure 28, resulting in revenue losses for the government.

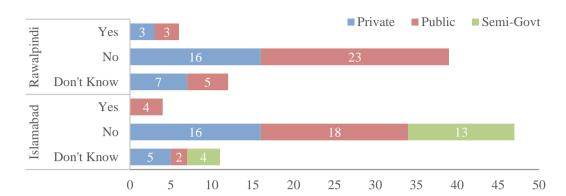


Figure 28: Does the DC rate for urban property valuation reflect the actual market price?



Figure 29: Does the FBR rate for urban property valuation reflect the actual market price?



Figure 30: Do you agree that building more cooperation and partnership among stakeholders will help solve problems and increase the efficiency of urban LAS?

Assessing Urban Land Administration Capacity to Achieve 2030 Agenda for Sustainable Development in Pakistan (12905)

5. CONCLUSION

Urban LASs in Pakistan face challenges that result in dissatisfaction among owner-buyers. The issues include a lack of transparency, corruption, delays, long queues, non-implementation of laws, property undervaluation, and lack of awareness and access to property-related laws and policies. Interview respondents emphasized using computerization, GIS technology, and standardization to resolve the LAS issues and challenges. Paksitan is still struggling to achieve SDGs related to LAS in the country. There is a further need to review existing legal, technical, and institutional functions to meet the LASs' challenges. Considerable efforts are ongoing to upgrade existing LAS and achieve the SDGs in the near future.

REFERENCES

- Abbasi, K. (2024). CDA to decide fate of technology wing today. *DAWN*. https://www.dawn.com/news/1824045
- ADB. (2024). *Pakistan National Urban Assessment: Pivoting toward Sustainable Urbanization* (Country Sector and Thematic Assessments, Issue. https://www.adb.org/sites/default/files/institutional-document/988626/pakistannational-urban-assessment.pdf
- AGPR. (2017). Special Audit Report on the Accounts of Housing Societies Directorate Capital Development Authority (Private Housing Schemes in Islamabad Capital Territory). Islamabad: Government of Pakistan, Retrieved from https://www.agp.gov.pk/SiteImage/Policy/3.%20Special%20AR%20Housing%20Societies.pdf
- Ahsan, M. S., Hussain, E., Ali, Z., Zevenbergen, J., Atif, S., Koeva, M., & Waheed, A. (2023). Assessing the Status and Challenges of Urban Land Administration System using Framework for Effective Land Administration (FELA): A Case Study in Islamabad. *Land*, *12*(8). https://doi.org/10.3390/land12081560
- Ahsan, M. S., Hussain, E., Lemmen, C., Chipofya, M. C., Zevenbergen, J., Atif, S., Morales, J., Koeva, M., & Ali, Z. (2024). Applying the Land Administration Domain Model (LADM) for Integrated, Standardized, and Sustainable Development of Cadastre Country Profile for Pakistan. *Land*, *13*(6), 883.
- Ahsan, M. S., Hussain, E., Lemmen, C., Zevenbergen, J., Atif, S., Chipofya, M., Ali, Z., Morales, J., & Koeva, M. (2024). Deriving Requirements for Integrated and Standardised Cadastre Profile from the Legacy Board of Revenue and the Contemporary Land Administration Systems. *Survey Review*. https://doi.org/10.1080/00396265.2024.2351624
- Ali, A., & Imran, M. (2021). National Spatial Data Infrastructure vs. Cadastre System for Economic Development: Evidence from Pakistan. *Land*, *10*(2), 188. https://doi.org/https://doi.org/10.3390/land10020188
- Ali, Z. (2013). Developing a framework to apply Total Quality Management concepts to land administration: the case of Islamic Republic of Pakistan University of Twente,]. Enschede. http://www.itc.nl/library/papers_2013/phd/zali.pdf

Assessing Urban Land Administration Capacity to Achieve 2030 Agenda for Sustainable Development in Pakistan (12905)

- Ali, Z., & Nasir, A. (2010). Land administration system in Pakistan–current situation and stakeholders' perception. *Framework*, 11, 16.
- Ali, Z., Zevenbergen, J., & Tuladhar, A. (2013). Quality assessment of the land administration system in Pakistan. *Journal of Spatial Science*, 58(1), 119-146.
- Baden-Powell, B. H. (1892). The land-systems of British India (Vol. 1). Clarendon Press.
- Butt, B. I., & Asad, A. Z. (2016). Refutation, Relinquishment and Inheritance: Exploring Women's Inheritance Rights in Pakistan. *Pakistan Journal of Social Sciences (PJSS)*, 36(2).
- Islamabad Capital Territory (Zoning) Regulation 2005, (2005). https://www.cda.gov.pk/documents/docs/bcs-2005.pdf
- CDA. (2020a). *Capital Authority Organogram*. Islamabad: CDA Retrieved from https://www.cda.gov.pk/documents/docs/CDA-Organogram.pdf
- CDA. (2020b). Review of Master Plan of Islamabd (2020-2040) Prepared by Federal Commission (Interim Report). Islamabad: Gazette of Pakistan Retrieved from https://www.cda.gov.pk/documents/docs/masterPlanInterimReport2020.pdf
- CDA. (2023). *Illega;/Un-authorized housing schemes in Islamabad*. Islamabad: Capital Development Authority, Retrieved from https://www.cda.gov.pk/housing/unauthorised schemes.asp
- DAWN. (2021). Ordinance transferring CDA wings to MCI challenged. *DAWN*. https://www.dawn.com/news/1665616/ordinance-transferring-cda-wings-to-mci-challenged
- Enemark, S. (2006). Understanding the land management paradigm. Proceedings: Innovative technology for land administration, Madison, Wisconsin, United States.
- Enemark, S., Williamson, I., & Wallace, J. (2005). Building modern land administration systems in developed economies. *Journal of Spatial Science*, *50*(2), 51-68. https://doi.org/https://doi.org/10.1080/14498596.2005.9635049
- FAO. (2002). *Land Tenure and Rural Development*. Food and Agricutture Organization (FAO). https://www.fao.org/3/y4307e/y4307e00.htm#Contents
- Govt of Pakistan. (2022). *Pakistan's Voluntary National Review: Implementing Best Practices to Build Forward Better in Decade of Action*. Islamabad: Ministry of Planning Development and Special Initiatives Retrieved from https://www.pc.gov.pk/uploads/report/VNR-v9.pdf
- Govt. of Punjab. (2024). *Private Housing Societies in Punjab*. Government of Punjab. Retrieved 05-May from https://ahs.punjab.gov.pk/
- Hasan, L. (2022). Strategies to Improve Revenue Generation for Islamabad Metropolitan Corporation. *The Pakistan Development Review*, *61*(3), 511-517. https://thepdr.pk/index.php/pdr/article/view/3000/2444
- Hasan, L., Chaudhry, A., Ahmad, A., & Jalil, H. (2021). *Slums, Sprawl and Contemporary Islamabad-A Doxiadis' Mess*. M. P. R. Archive. https://mpra.ub.uni-muenchen.de/108735/
- Hussain, S., & Jullandhry, S. (2020). Are urban women empowered in Pakistan? A study from a metropolitan city. Women's Studies International Forum,
- Javed, N., Hasan, R., & Qureshi, N. N. (2020). Developing a national urban policy: a case study of Pakistan. In D. Kundu, R. Sietchiping, & M. Kinyanjui (Eds.), *Developing*

- *National Urban Policies: Way forward to green and smart cities* (pp. 121-146). Springer. https://doi.org/https://doi.org/10.1007/978-981-15-3738-7
- Karra, K., Kontgis, C., Statman-Weil, Z., Mazzariello, J. C., Mathis, M., & Brumby, S. P. (2021). Global land use/land cover with Sentinel 2 and deep learning. 2021 IEEE international geoscience and remote sensing symposium IGARSS,
- Khaleel, B., Ahmed, K., & Shah, S. S. A. (2023). Critical Discourse Analysis of Pakistani Inheritance Law and Justice System for Women. *Pakistan Social Sciences Review*, 7(3), 87-100. https://doi.org/10.35484/pssr.2023(7-III)08
- Khan, M. I. (2021). Property Tax Mapping and Assessment Using GIS: Case study of Rawalpindi City Lund University,]. Swedon.
- MCI versus CDA W.P. No.4298/2019, (Islamabad High Court 2020). http://mis.ihc.gov.pk/attachments/judgements/110977/1/WP-4298-2019______637444100081996993.pdf
- Malik, S., Roosli, R., Tariq, F., & Yusof, N. a. (2020). Policy framework and institutional arrangements: Case of affordable housing delivery for low-income groups in Punjab, Pakistan. *Housing Policy Debate*, *30*(2), 243-268. https://doi.org/10.1080/10511482.2019.1681018
- Nayak, P. (2020). Land Reforms to Land Titling: Emerging Paradigms of Land Governance in India. Sage Publications Pvt. Limited.
- The West Pakistan Muslim Personal Law, Gazette of Pakistan (1962). http://punjablaws.gov.pk/laws/135.html
- Land Revenue Act 1967, Act No. XVII OF 1967 Government of Pakistan (1967). http://punjablaws.gov.pk/laws/212.html#_ftn2
- The Partition of Immovable Property Act, Gazette of Pakistan (2012). http://punjablaws.gov.pk/laws/2528.html
- Islamabad Capital Territory Local Government Act 2015 Government of Pakistan (2015). https://pakistancode.gov.pk/pdffiles/administrator2cd0fb199558bc5fb239d66d51d21e 27.pdf#viewer.action=download
- The Enforcement of Women's Property Rights Act Government of Pakistan (2020). https://pakistancode.gov.pk/pdffiles/administrator080fe2813f4e31fb566cb0385a414fe 1.pdf
- Islamabad Capital Territory Local Government Act 2021 Government of Pakistan (2021). https://na.gov.pk/uploads/documents/61e7f9e1779c1_389.pdf
- Payne, G. (2001). Urban land tenure policy options: Titles or rights? *Habitat international*, 25(3), 415-429. https://doi.org/https://doi.org/10.1016/S0197-3975(01)00014-5
- PBS. (2024a). 7th Population and Housing Census Detailed Results. Islamabad: Pakistan Beurue of Statistics Retrieved from https://www.pbs.gov.pk/digital-census/detailed-results
- PBS. (2024b). 7th Population and Housing Census: First Ever Digital Census Key Findings Report. Islamabad: Ministry of Planning Development and Special Initiatives, Government of Pakistan Retrieved from
- https://www.pbs.gov.pk/sites/default/files/population/2023/Key_Findings_Report.pdf PLRA. (2024). *PLRA Organogram*. Punjab Land Records Authority. Retrieved 19 August from https://www.punjab-zameen.gov.pk/Organogram

Muhammad Sheraz Ahsan, Salman Atif (Pakistan), Christiaan Lemmen (Netherlands), Ejaz Hussain (Pakistan) and Mila Koeva (Netherlands)

FIG Regional Conference 2024 - Nepal Climate Responsive Land Governance and Disaster Resilience: Safeguarding Land Rights Kathmandu, Nepal, 14–16 November 2024

- Rahman, T. (2024). Shaky ground: the fraud of property in Lahore. *City*, 1-12. https://doi.org/10.1080/13604813.2024.2322786
- Robinson, F. H. (1856). An Account of the Land Revenue in British India. W Thacker & Co.
- Sengupta, A., Lemmen, C., Devos, W., Bandyopadhyay, D., & Van der Veen, A. (2016). Constructing a seamless digital cadastral database using colonial cadastral maps and VHR imagery—an Indian perspective. *Survey Review*, 48(349), 258-268.
- Shabbir, M., Shahid, M., Atif, M., & Niaz, U. (2020). Land Record Computerization brings more Trouble for Farmers in Punjab, Pakistan. *Journal of Business and Social Review in Emerging Economies*, 6(2), 753-760. https://doi.org/10.26710/jbsee.v6i2.1216
- Tariq, F., Salman, M., Hasan, J., Zafar, Z., Malik, S., Nawaz, M., Gul, A., & Sheikh, N. B. (2018). Appraisal of national housing policy-a case of Pakistan. *Technical Journal University of Engineering and Technology (UET) Taxila*, 23(03), 1-8. https://tinyurl.com/mpeuryte
- Unger, E.-M., Bennett, R. M., Lemmen, C., & Zevenbergen, J. (2021). LADM for sustainable development: An exploratory study on the application of domain-specific data models to support the SDGs. *Land Use Policy*, *108*, 105499.
- Wani, S., Shaikh, H., & Harman, O. (2020). Urban property taxes in Pakistan's Punjab [Policy Brief].
- World Bank. (2020). *Population living in slums* (% of urban population) World Bank,. https://data.worldbank.org/indicator/EN.POP.SLUM.UR.ZS?end=2020&locations=P K-IN-BD&start=2000&view=chart
- World Bank. (2022). Pakistan Punjab Urban Land Systems Enhancement Project (PAD3906). http://documents.worldbank.org/curated/en/697141647441927504/Pakistan-Punjab-Urban-Land-Systems-Enhancement-Project

BIOGRAPHICAL NOTES

Muhammad Sheraz Ahsan is PhD Remote Sensing and GIS student at the Institute of Geographical Information Systems (IGIS), National University of Sciences and Technology (NUST), Islamabad, Pakistan. He has also been affiliated as a Guest Researcher at the Faculty of Geo-Information Science and Earth Observation of the University of Twente in the Netherlands. His core research interests include urban land administration systems, GIS applications, Digital Twin, and Land valuation.

Salman Atif is an Associate Professor of Remote Sensing and GIS at the Institute of Geographical Information Systems (IGIS), National University of Sciences and Technology (NUST), Islamabad, Pakistan. His research interests include understanding of our natural environment, its relationship with human presence and activities and how to map and monitor the effects of one on the other.

Christian Lemmen is a retired full Professor of Land Information Modelling at the Faculty of Geo-Information Science and Earth Observation of the University of Twente in the Netherlands and a Senior Geodetic Advisor at Kadaster International (retired since 2023).

Ejaz Hussain is an Associate Dean at the Institute of Geographical Information Systems (IGIS), National University of Sciences and Technology (NUST), Islamabad, Pakistan. He holds MS and Ph.D. degrees in Geomatics Engineering from Purdue University USA. He has vast work experience in Civil and Geomatics Engineering with an emphasis on the use of Remote Sensing and Geospatial data for various Earth resource applications.

Mila Koeva is an Associate Professor and Head of the Department of Urban and Regional Planning and Geoinformation Management (ITC-PGM) at the Faculty of Geo-Information Science and Earth Observation of the University of Twente in the Netherlands. She has a PhD in "3D modeling in architectural photogrammetry" from the University of Architecture, Civil Engineering, and Geodesy in Sofia, Bulgaria

Jaap Zevenbergen is a professor of land administration and management at of the Department of Urban and Regional Planning and Geoinformation Management (ITC-PGM) at the Faculty of Geo-Information Science and Earth Observation of the University of Twente in the Netherlands. His research focuses on land administration in the majority of countries. He also sits on the Board of the Land Portal Foundation. He obtained Master degrees in geodetic engineering from Delft University of Technology and in law from Leiden University. In 2002 he received a PhD from Delft University of Technology on the topic of systems of land registration.

Zahir Ali is an Associate Professor at the Institute of Space Technology. He obtained PhD degree from the Department of Urban and Regional Planning and Geoinformation Management (ITC-PGM) at the Faculty of Geo-Information Science and Earth Observation of the University of Twente in the Netherlands.

Assessing Urban Land Administration Capacity to Achieve 2030 Agenda for Sustainable Development in Pakistan (12905)

Muhammad Sheraz Ahsan, Salman Atif (Pakistan), Christiaan Lemmen (Netherlands), Ejaz Hussain (Pakistan) and Mila Koeva (Netherlands)

FIG Regional Conference 2024 - Nepal Climate Responsive Land Governance and Disaster Resilience: Safeguarding Land Rights Kathmandu, Nepal, 14–16 November 2024 **Abdul Waheed** is an Associate Professor Head of the Department of Urban and Regional Planning at the School of Civil and Environmental Engineering, National University of Sciences and Technology (NUST), Islamabad, Pakistan. He holds PhD degree in Sustainable Urban planning from Asian Institut of Technology, Thailand

CONTACTS

Mr. Muhammad Sheraz Ahsan

Institute of Geographical Information Systems, National University of Sciences and Technology (NUST) & Faculty of Geo-Information Science and Earth Observation (ITC), University of Twente

H-12 Campus, Off Kashmir Highway

Islamabad

PAKISTAN

Tel. +923336004252 and +3187091137

Email:msheraz.phd20igis@student.nust.edu.pk, m.s.ahsan@utwent.nl

Web site: www.igis.nust.edu.pk

Dr. Salman Atif

Institute of Geographical Information Systems, National University of Sciences and Technology (NUST)

H-12 Campus, Off Kashmir Highway

Islamabad

PAKISTAN

Tel. +9251908544

Email:salman.atif@igis.nust.edu.pk Web site: https://igis.nust.edu.pk

Dr. Christian Lemmen

Faculty of Geoinformation and Earth Observation (ITC), University of Twente,

7522 NH, Enschede

The Netherlands

Tel. +31534897983

c.h.j.lemmen@utwente.nl

Web site: www.itc.nl

Dr. Ejaz Hussain

Institute of Geographical Information Systems, National University of Sciences and Technology (NUST)

H-12 Campus, Off Kashmir Higway

Islamabad

PAKISTAN

Tel. +9235190854400

Assessing Urban Land Administration Capacity to Achieve 2030 Agenda for Sustainable Development in Pakistan (12905)

Muhammad Sheraz Ahsan, Salman Atif (Pakistan), Christiaan Lemmen (Netherlands), Ejaz Hussain (Pakistan) and Mila Koeva (Netherlands)

FIG Regional Conference 2024 - Nepal

Climate Responsive Land Governance and Disaster Resilience: Safeguarding Land Rights

Kathmandu, Nepal, 14-16 November 2024

Email:salman.atif@igis.nust.edu.pk Web site: https://igis.nust.edu.pk

Dr. Mila Koeva

Faculty of Geoinformation and Earth Observation (ITC), University of Twente,

7522 NH, Enschede

The Netherlands

Tel. +31534874410

m.n.koeva@utwente.nl

Web site: www.itc.nl

Dr. Jaap Zevenbergen

Faculty of Geoinformation and Earth Observation (ITC), University of Twente,

7522 NH, Enschede

The Netherlands

Tel. +31534847351

j.a.zevenbergen@utwente.nl

Web site: www.itc.nl

Dr. Zahir Ali

National Centre for Remote Sensing and GIS, Institute of Space Technology

Karachi, 75270

Pakistan

Tel. +3333243647

drzahirali@yahoo.com

Web site: www.ist.edu.pk

Dr. Abdul Waheed

Department of Urban and Regional Planning, National University of Sciences and

Technology (NUST)

H-12 Campus, Off Kashmir Highway

Islamabad

PAKISTAN

Tel. +92519085451

Email:drwaheed@nit.nust.edu.pk Web site: https://nice.nust.edu.pk

Assessing Urban Land Administration Capacity to Achieve 2030 Agenda for Sustainable Development in Pakistan (12905)

Muhammad Sheraz Ahsan, Salman Atif (Pakistan), Christiaan Lemmen (Netherlands), Ejaz Hussain (Pakistan) and Mila Koeva (Netherlands)

FIG Regional Conference 2024 - Nepal

Climate Responsive Land Governance and Disaster Resilience: Safeguarding Land Rights

Kathmandu, Nepal, 14-16 November 2024